FUKIEN SECONDARY SCHOOL S1 First Term Uniform Test (2021-2022) Geography (45 minutes)

Date: 8th November 2021

Time: 8:30 a.m. - 9:15 a.m.

Name:	
Class:	No.:

Instructions to Candidates:

- 1. The full mark of this paper is 100.
- 2. Write ALL answers on the answer sheets provided.
- 3. Hand in both the question paper and the answer sheets at the end of the test.

I. Multiple Choice Questions (20 marks)

Choose the best answers and put a \checkmark in the correct boxes on the answer sheets.

- 1. Objects shown by symbols are called _____ on a map.
 - A. grid data
 - B. patterns
 - C. bird's-eye-views
 - D. conventional signs
- 2. What does a plan usually show?
 - (1) The distribution of classrooms in a school
 - (2) The routes of emergency escape in a building
 - (3) The location of shops in a shopping mall
 - (4) The distribution of countries in the world
 - A. (1), (2) and (3) only
 - B. (1), (2) and (4) only
 - C. (1), (3) and (4) only
 - D. (2), (3) and (4) only

3. What does the symbol below represent?



- A. Museum
- B. Police station
- C. Toilet
- D. Car park
- 4. What does the symbol below represent?



- A. Clinic
- B. Hospital
- C. Mosque
- D. Tsz Tong

5. A map is a drawing of the ground as viewed______ from _____.

- A. horizontally; above
- B. horizontally; below
- C. vertically; above
- D. vertically; below
- 6. Which of the following features can be located by using a map?
 - A. A toilet in a school
 - B. An escalator in a shopping mall
 - C. Tai Po MTR station
 - D. A supermarket in a shopping mall

- 7. A tourist needs a/an _____ to go from one place to another in a city.
 - A. world map
 - B. street map
 - C. seating plan
 - D. aerial photo

8. The vertical grid lines on a map are called ______.

- A. eastings
- B. southings
- C. westings
- D. northings
- 9. What is the function of a grid system?
 - A. To find the actual size of an object
 - B. To find the actual distance on the ground
 - C. To tell the location of an object on a map
 - D. To show the shape of an object on a map
- 10. Which of the following is **not** a direction in compass point?
 - A. NNE
 - B. ESE
 - C. WNW
 - D. SSN

II. Data-based Questions (70 marks)

 Figure 1a shows a picture of a living room. Figures 1b and 1c show the same area in Tuen Mun. Study the information carefully and answer questions (a) to (e).



Figure 1a

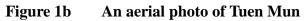
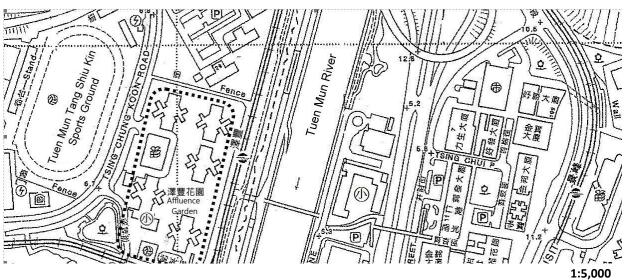




Figure 1c A map of Tuen Mun

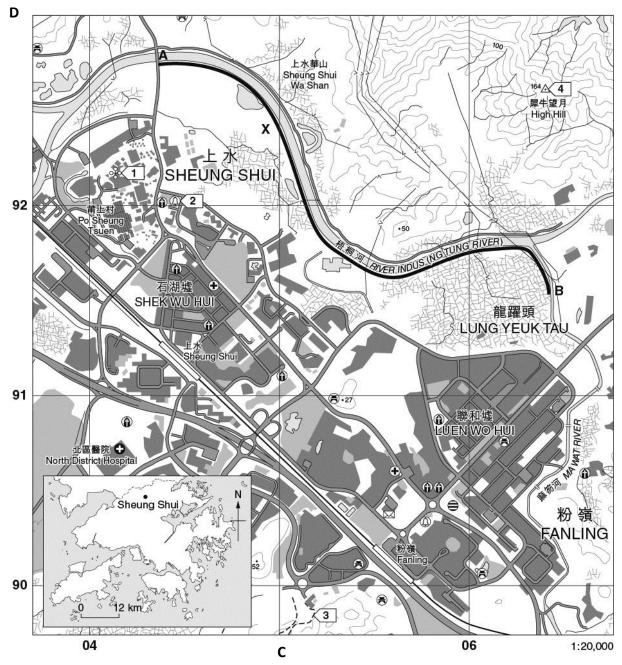


Page 5 of 6 pages

(2 marks)

(2 marks)

- (a) Refer to Figure 1a. Draw a plan of the living room on the answer sheets. (5 marks)
- (b) What is the rule of drawing the plan in question (a)?
- (c) Refer to Figure 1b. How was the aerial photo taken?
- (d) What are the differences between Figures 1b and 1c? Circle the correct answers on the answer sheets.(8 marks)
- (e) Refer to Figures 1b and 1c.
 - (i) Give the name of sports ground A.
 - (ii) Identify feature B.
 - (iii) Identify feature C.
- 2. Study the map below carefully and answer questions (a) to (n).



- (1 mark)
- (2 marks)
- (2 marks)

S1 Geography	Page 6 of 6 pages
(a) What are the five basic information of a map?	(5 marks)
(b) Identify the values of C and D.	(4 marks)
(c) What is the scale of the map?	(1 mark)
(d) What colour should be used to show the following features on the map?	
(i) Ng Tung River	(2 marks)
(ii) North District Hospital	(2 marks)
(iii) Main road	(2 marks)
(iv) Farmland	(2 marks)
(e) Identify the conventional signs of Features 1 to 4.	(8 marks)
(f) How many churches are there on the map?	(2 marks)
(g) Describe two differences between grid square and grid reference.	(4 marks)
(h) Find the grid square of Shek Wu Hui.	(2 marks)
(i) Find the grid reference of Features 1 and 4.	(4 marks)
(j) What is the compass point of point X from point A?	(2 marks)
(k) What is the compass point of Shek Wu Hui from Luen Wo Hui?	(2 marks)
(1) What is the whole-circle bearing of point X from point B?	(2 marks)
(m) What is the reduced bearing of point A from point B?	(2 marks)
(n) What is the height of High Hill (Feature 4)?	(2 marks)

III. Long Question (10 marks)

Answer the question below in complete sentences and paragraphs.

1.	. (a) What does a topographic map show? Give three examples of features shown.	
	(b) What is a thematic map? Give one example.	(4 marks)

-- End of Question Paper --